Mossy Mossy Month of May

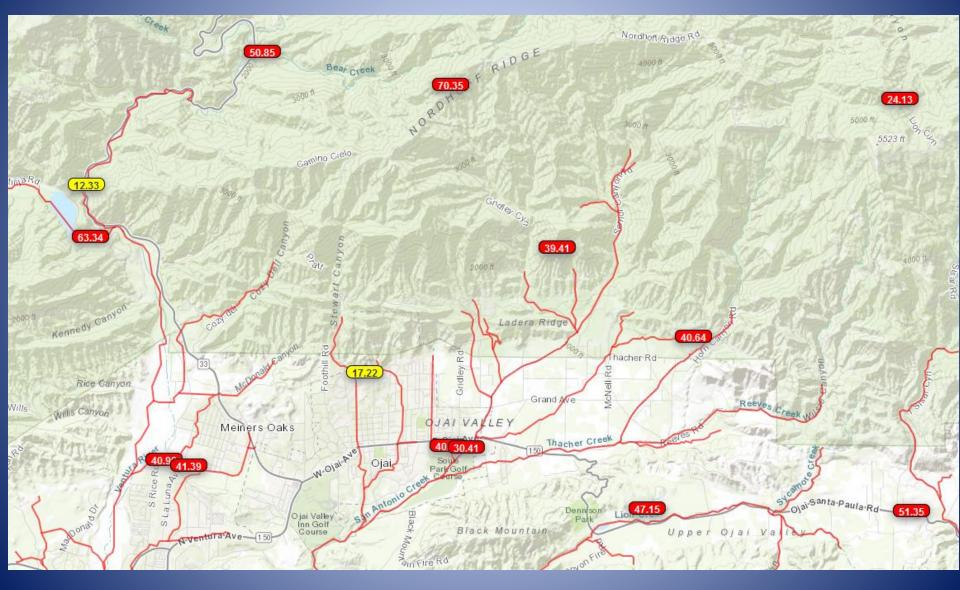
Ojai Basin conditions, spring 2023

OBGMA
Ojai, California

Jordan Kear, PG, CHG 25 May 2023



Year to Date Rainfall Totals



How much is this?

- 41.01 inches on valley floor to date
- 71.76 inches on ridgetop
- 198.3% of average

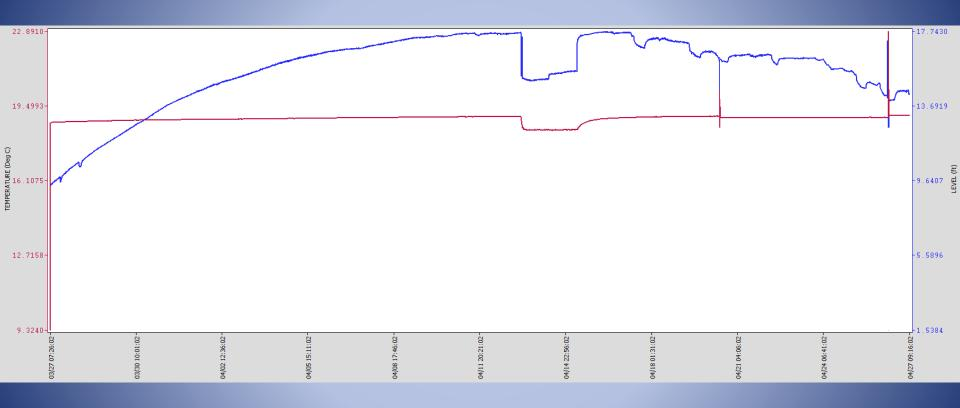
 Driest April on record (well, a tie... at zero)

How has the basin responded?

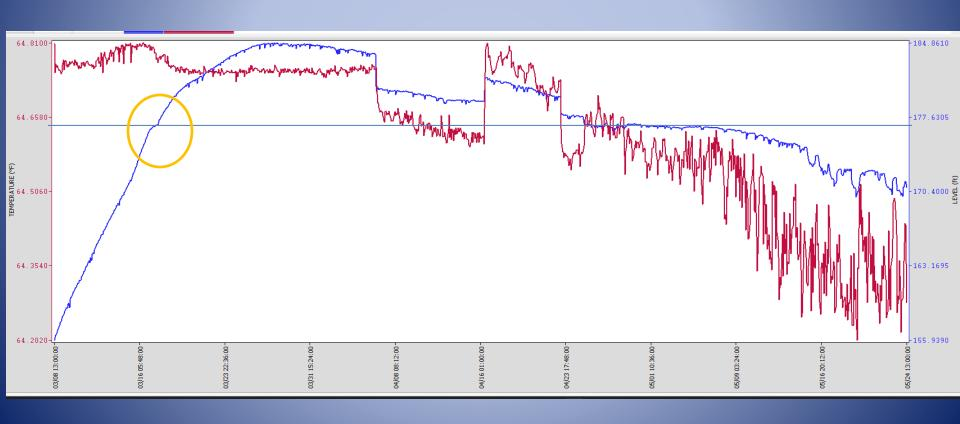
- Surface water continuous flow from Late December through late January
- Continuous flow returned with February 24 storms (Reeves Creek now discontinuous)
- Likely full with a peak on April 13
- Historic High?

Time / Number of generations

Key Well – Elrod – Peaking over April 2023

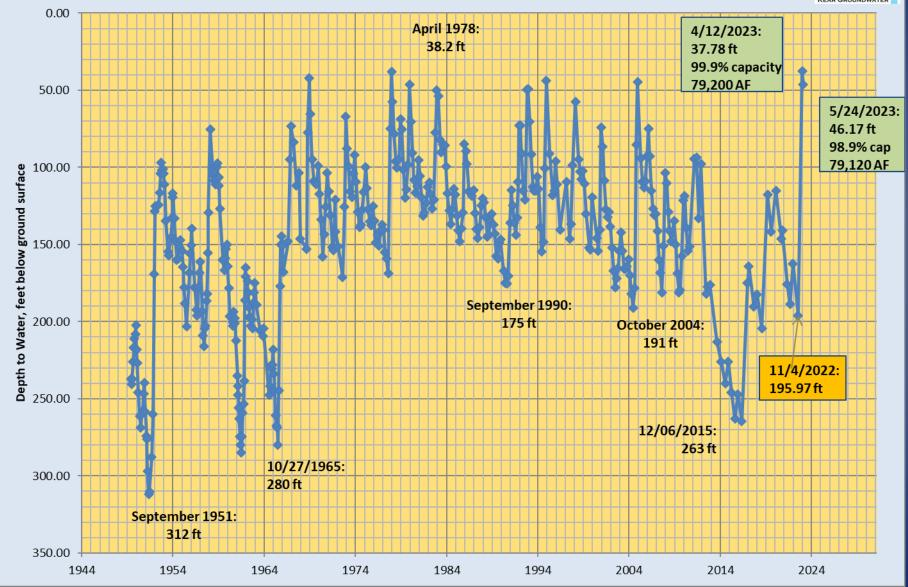


Lagomarsino Artesian pressure

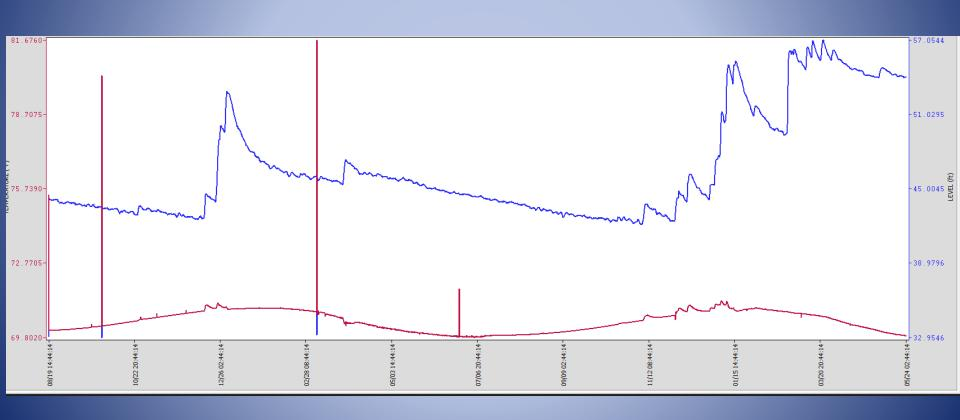


Depth to Water: Ojai Basin Key Well Area 04N/22W-5L8 & 5L5 (Carne and Grand)

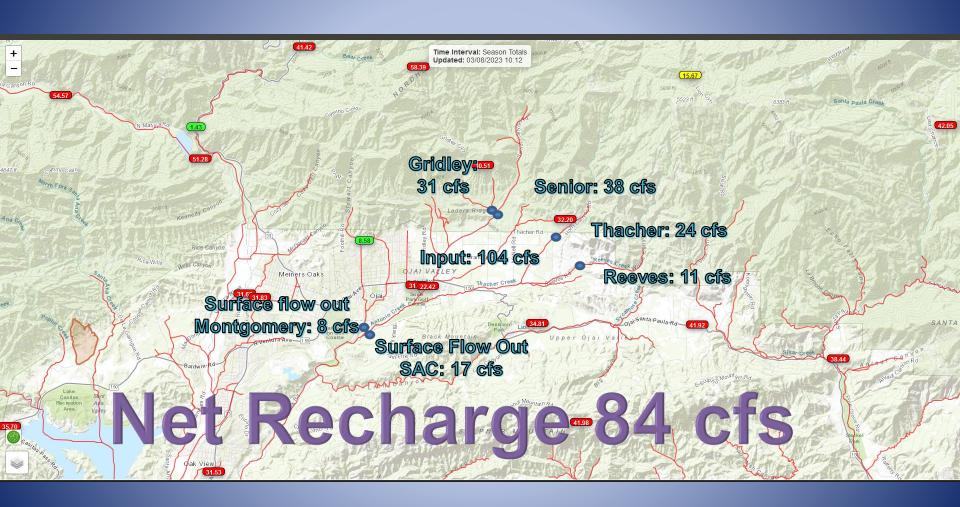




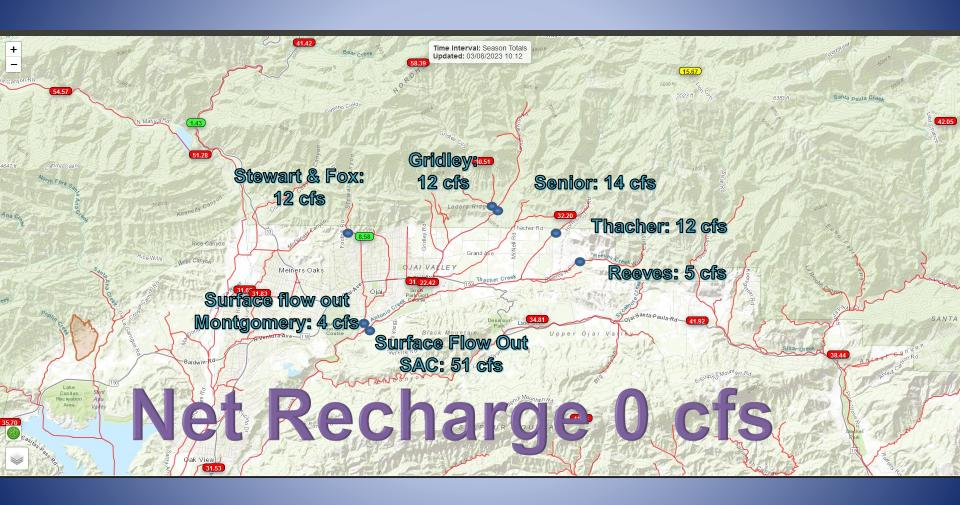
Perched system South Fulton Street DDMW



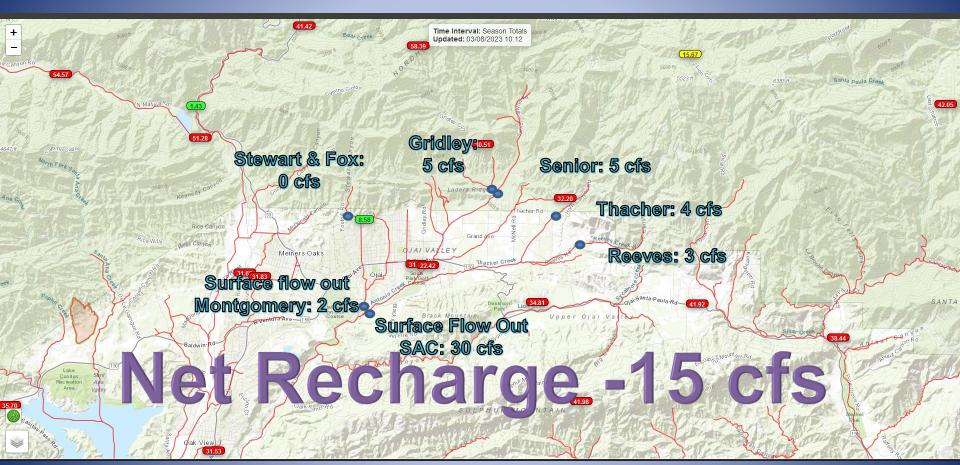
Inflow 6 March 2023



Inflow 20 April 2023



Inflow 24 May 2023



30+/- artesian wells @ 0.1 cfs=3 cfs?

Perched system contribution = 12 cfs?



Algae in Gridley above confluence



San Antonio Creek at Ladera



Thacher Creek near basin entry



Reeves Creek near basin entry



San Antonio Creek at Grand



Downstream from Grand



Thacher at Boardman Road



Artesian Well near Boardman and Ojai Avenue



Creek near Daly Park



Flow increasing through city





Outflow Point



SAC at Old Creek Road

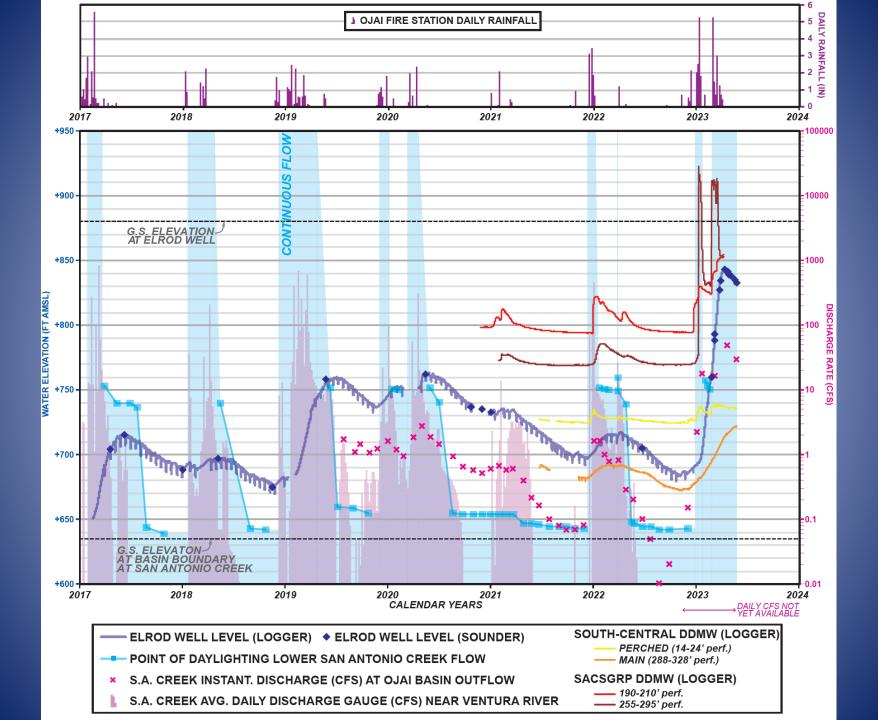


SAC at Ventura River



Artesian Flow in Monitoring Well





Forward

- Better estimates of perched system aquifer Storativity and transmissivity
 Extent and gradient
- Water quality in wells and creeks
- Replace logger in SAC near discharge